


# Chumphon Chumphon

























	13	

HOW TO GET THERE	7
ATTRACTIONS	8
Amphoe Mueang Chumphon	8
Amphoe Pathio	15
Amphoe Tha Sae	17
Amphoe Sawi	18
Amphoe Thung Tako	19
Amphoe Lang Suan	19
Amphoe Lamae	21
Amphoe Phato	21
INTERESTING ACTIVITIES	23
MAJOR EVENTS	25
LOCAL PRODUCTS	26
SOUVENIR SHOPS	27
FACILITIES IN CHUMPHON	27
Accommodation	27
Restaurants	30
USFFUL CALLS	31



#### **Thai Term Glossary**

Amphoe: District

Ao: Bay Ban: Village

Chedi: Stupa or Pagoda

Hat: Beach Khao: Mountain Khlong: Canal Ko: Island Laem: Cape

Mueang: Town or City Namtok: Waterfall Tambon: Sub-district

Wat: Temple

Note: English spelling here given tries to approximate Thai pronunciation. Posted signs may be spelled differently. When seeking help from a Thai for directions, point to the Thai spellings given after each place name.

Chumphon province has been recorded and known since 1098 as the border city of Nakhon Si Thammarat (province). "Goat Symbol" was used as the province's emblem. Chumphon was a dominion in south of Ayutthaya kingdom in the era of Trailokkanat majesty king, there after the administration has been changed and Chumphon has became "Province".

The name "Chumphon" has been assumed variously in its origin meaning, such as "Chumnumphon" (merging of people) because it was a frontier of marching, either from north or south, people from both parts came and were together, then the name "Chumnumphon" had been later called "Chumphon". Another assuming of name "Chumphon" is from "Chumnumphon" which means gathering of "Blessing", because before the marching, the commanders usually worshiped the God and asked the God to bring them the

victory in war in order to encourage their team and when the wishes were grant, they then later called the place "Chumnumphon" or "Prachumphon".

Another assuming is that the name was made from Banyan Tree. There are plenty of Banyan Trees in the area where Chumphon locate because it's located at the Ta-Pau riverside, banyan tree has also became a symbol of Chumphon.

# Distances from Chumphon to Nearby Provinces

Ranong	117 kilometres
Prachuap Khiri Khan	183 kilometres
Surat Thani	193 kilometres

# Distances from Amphoe Mueang Chumphon to Other Districts

30 kilometres
32 kilometres
45 kilometres
62 kilometres
76 kilometres
95 kilometres
115 kilometres

#### **HOW TO GET THERE**

By Car: From Bangkok take Highway no. 35 (Thonburi-Pak Thor route) then onto Highway No. 4 (Phetchakasem Road) at Amphoe Pak Tho passing through Phetchaburi, Prachuap Khiri Khan Province before arriving at Pathom Phon Intersection. Take the left turn to Chumphon city centre by taking Highway No. 327 for another 8 kilometres. Total distance is at 463 kilometres.

**By Bus:** There is a daily air-conditioned bus from Bangkok to Chumphon. The bus leaves the Southern Bus Terminal on Borommaratchachonnani



Road. For more information, please contact,

- -The Transport Co., Ltd Tel. 0 2894 6122 or visit the website: www.transport.co.th.
- -Chok Anan Tour Co., Ltd. Tel. 0 2894 6902, Chumphon Office Tel. 0 7751 1480, 0 7751 1757. -Suwannati Tour Co., Ltd. Tel. 0 2894 6066-7, Chumphon Office Tel. 0 7750 4901, 0 7750 1535 By train: From Bangkok's Hualamphong Railway Station, visitors can take the rapid and express train services. For information, please contact Tel. 1690 For reservation, please call

By Air: There are many airlines operating flights from Bangkok to Chumphon Airport, as follows: From Don Mueang Airport

Tel. 0 2220 4444 or Chumphon Station Tel. 0

7751 1103 www.railway.co.th.

- -Thai Air Asia Tel. 0 2515 9999, Chumphon Office Tel. 0 7759 1267 www.airasia.com
- -Nok Air Tel. 1318, Chumphon Office Tel. 0 7759 1121 www.nokair.com.

#### **Transportation within Chumphon** and from Chumphon to Nearby **Provinces**

**Bus:** leave from Chumphon Bus Terminal which located on Phetchakasem Road Tel. 0 7757 6796, as follws: Chumphon-Ranong-Phuket, Chuphon-Hat Yai.

**Van:** There are van services to provinces and sub-districts as follow:

- -Chumphon-Nakhon Si Thammarat Tel. 0 7750 6326
- -Chumphon-Surat Thani-Prachuap Khiri Khan Tel. 0 7757 2021
- -Chumphon-Ranong, take van services at Tha Tapao Road Tel. 0 7757 0643.



Wat Chao Fa Sala Loi

#### **ATTRACTIONS**

#### **Amphoe Mueang Chumphon** Chumphon National Museum (พิพิธภัณฑ์ สถานแห่งชาติจังหวัดชุมพร)

is located in new Chumphon Governmental Centre. The museum displays historical and precious ancient materials of Chumphon. It was built in 1995. Library is on the ground floor, and there are 8 divided parts such as Chumphon Today, History of Chumphon, Chumphon during the Worldwar II, Chumphon and the typhoon etc. by displays in a form of pictures, sound-light, signs with details,

models, imitation of some important places of Chumphon. The show "Gay Typhoon" will perform 2 times a day at 10.00 a.m. and 02.00 p.m. The museum is open for the public from Wednesday to Sunday, except for the official holidays, during 09.00 a.m. - 04.00 p.m. The entrance fee is 100 Baht per person. For more information, please contact at Tel. 0 7763 0758, 08 5784 2491

#### Wat Pradoem (วัดประเดิม)

Wat Pradoem, the archeological place of Chumphon located at Mu 2, Tambon Takdat. The local archaeologist believe that this temple was a former city of Chumphon because they have found cornerstone, at first they thought they were the pillar but later they also found run-down of Lord Buddha sculptures which the local villagers called them as Prakoi (Buddha's relic pagoda) in Srivijaya period and also found about twenty of Buddha's head sculptures which made in sandstone, the evidence of Srivijaya arts including the arch of chapel school made in crystal with pediment pattern, the symbol of local's architecture in that time. Besides, lot of groundwork and cornerstone have been found, which is noted as the evidence of the local ancestor's culture.

To get there: 6 Kms from Pathomphon junction, after passing under the train rail bridge you will see Soi Mueang Chumphon 15 (Soi Wat Pradoem), drive in the soi for about 2 kms, the temple is located at the left side.

#### Wat Chao Fa Sala Loi (วัดเจ้าฟ้าศาลาลอย)

is located at Mu 7, Tambon Bangleuk, 4 kilometres from Chumphon city a long the paved road of Tesaban-Phetkasem route and take the right turn for another 2 kilometres. This old temple is worshipped among the Chumphon people through the strong faith in Luang Pu Song Chanthasaro whose body still remains undecayed. Besides that, there is a big Sala tree with beautiful shape where we believed that Lord Buddha was born under this tree.

#### Military Youth Monument (อนุสาวรีย์ยุวชน ทหาร)

is located on Highway No. 4001 (Chumphon-Pak Nam), Tambon Bang Mak, close to Tha Nang Sung bridge. It is about 5 kilometres away from the city. This monument is built to commemorate the bravery of military youth for their fight against the Japanese troop in 1941 during the Worldwar II.

Military Youth Monument



#### Hat Pharadonphap (หาดภราดรภาพ)

This beach called Pharadonparp (Brotherhood) by the reason that during the War time, Thai and Japan had a treaty on this island. The road is full of coconut trees for around 3 kilometres. restaurants and fisherman village are also located on this beach along the coast.

To get there: This beach is 12 kilometres away from Chumphon by taking Highway No. 4119 then change to Highway No. 4098 for another 1 kilometre.

#### Hat Sai Ri (หาดทรายรี)

This scenic white sandy beach is approximately 20 kilometres from Chumphon on Highway No. 4119 and 4098. There are bus services from town to the beach. Around the corner of the beach, there is the monument of Prince Krom Luang Jumborn Khet Udomsakdi who found the Royal Thai Navy. This place is the scared place of the people in Chumphon and nearby provinces. The old and new shrine including Mo Phon Herbs Garden are also situated here on the foothill along the seacoast.

#### Prince Jumborn Warship (เรือรบหลวงชุมพร)

It is a torpedo warship which has 68 metres length, and 6.55 metres wide. This war ship was put out of the duty on 26 November 1975 then moved to Hat Sai Ri in 1979. Opening time is at 06.30 a.m-08.00 p.m.

#### Khao Chao Mueang (เขาเจ้าเมือง)

This mountain is located next to Hat Sai Ri. Turn right along the asphalted road for another 1 kilometre then turn left and keep going for another 400 metres. There is



Hat Pharadonphap



Hat Sai Ri, Muko Chumphon National Park

Chumphon National Park Natural Learning Centre and the scenery point where a panoramic view of the various islands can be viewed.

#### Muko Chumphon National Park (อุทยาน แห่งชาติหมู่เกาะชุมพร)

Announced as a National Park in 1989, with a former name of "Hat Sai Ri National Park", after that this national park has changed the name to Muko Chumphon on 24 February 1999. Muko Chumphon is covering the total area of 317 square kilometres includes Chorakae island in Amphoe Pathio until Ngam Yai island, Ngam Noi island, Samet island, Maphrao island, Mattra island, Thong Lang island, Langka chio island, Thung ka in Amphoe Mueang and some islands in Amphoe Sawi, Amphoe Thung Tako until Thong-krok bay in Amphoe Lang

Suan. The Tourist Information Centre of Muko Chumphon National Park is located in the middle of mangrove forest where connected with the wooden-bridge walkways for nature study of plants and wild animals. Muko Chumphon National Park has a beach with more than 100 kilometres long which covering more than half of overall area of Chumphon. There are many beautiful beaches such as Thung Makham Nai bay and Thung Makham Nok bay, Arunothai bay. Besides that, the area of National Park also covers Sai Ri beach where Prince Krom Luang Jumborn Khet Udomsakdi shrine and the scenic point are located. This national park is consists of more than 40 islands, some spot is suitable for divingand relaxation such as Ko Langka Chio, Ko Mattra, Ko Ngam Yai and Ko Ngam Noi. Admissionfee for Adult 200 Baht, for

Children100 Baht.The National Park provides accommodation. For more information. please contact Muko Chumphon National Park Tel. 0 7755 8144-5 www.dnp.go.th

Interesting attractions within the National Park: Ko Maphrao (เกาะมะพร้าว) This small 100-metre long white sandy island located 1 kilometre from Sai Ri beach. There is a beautiful coral reef in the west where tourists can go swimming. Maprao island is a bird's nest concessionary island, for visitors who wish to visit the island should obtain permission 1 week in advance at Tel. 0 7751 1551 so that the office will provide a staff and tour guide to take care while visitors staying on the island. For visitors who want to dive, please contact Muko Chumphon National Park Office at Tel. 0 7755 8144-5.

Ko Mattra (เกาะมาตรา) This is a big island with only 45 minutes away. There are many rocks in front of the beach. Visitors can snorkelling around the island. Accommodations, restaurants and rooms are available here. For reservation and information, please contact Muko Chumphon National Park Office at Tel. 0 7755 8144-5.

Ko Langka Chio (เกาะลังกาจิ๋ว) This white sandy beach island is a bird's nest concessionary island, located at least 8 kilometres away from Thung Makham bay. There are no habitations on the island except for the hut of the bird's nest inspector. Another interesting point of this Langka Jiew island is that the signature of

Ko Langka Chio







"Cho Po Ro" and year of Bangkok era craved on the stone in front of the cave entrance. The island consists of 2 bays, Makham Nai and Makham Nok bay which have the curve shape with the bench that appeared between these 2 bays. This island is suitable for relaxation, and there is a line of coconut trees along the coast as well.

Ko Lava (เกาะละวะ) or Lava Island is a small-size island which located near Maphrao Island. Chumphon Archipelago National Park Office is responsible of this island. Visitors usually go to this island for a coral snorkeling and diving due to there is some beautiful coral reefs especially the marine flowers which are colorful. Visitors can buy a tour package or rent a boat at Pharadonpap beach and Thung Makham Noi bay.

Ko Thalu (เกาะทะล) This island is 13 kilometres away from Chumphon estuary. It is a small limestone island which has many big cavities above water surface. It is possible to swim across the sea to the opposite side. This is land is also known as a popular island for visitors who love diving to see some corals including variety of marine flowers. During March-April, there will be the seagull flocks come to plant their eggs on this island.

Ko Ngam Yai and Ko Ngam Noi (เกาะง่ามใหญ่ และเกาะง่ามน้อย) is located in the southern part of Thung Wua Laen bay, 17 kilometres away from the coast. It is a bird's nest concessionary island. The local villagers are living by fishing and selling the bird's nest. This island is one of the best places for diving because of the beautiful coral reef around the island.

#### **Amphoe Pathio**

# Tham Khao Phlu Wildlife Conservation

Area (เขตอนุรักษ์สัตว์ป่าถำเขาพลู)

is located at Mu 3, Tambon Chumkho. Starts from Highway No. 4 on Phetkasem road (Chumphon-Pathio road), take Highway No. 3201 until reached the guidepost at Tambon Chumkho area. The area is covered with limestone mountain range in beautiful shape, parallel to the road. This is the habitat of 3 flocks

Coral Reef, Ko Ngam Yai





Hat Thung Wua Laen

#### Ao Bo Mao (ค่าวงเคเมา)

Visitors can hire a boat to Ko Khai where 6 kilometres away from this wide with long sandy beach bay. Visitors can spend the time with snorkeling and see the coral. There are abundant of fishes around the island, fishing is popular here.

#### Hat Thung Wua Laen (หาดทุ่งวัวแล่น)

located in Mu 8, Tambon Sa Pli, approximately 16 kilometres from Chumphon city centre along Chumphon-Hat Thung Wua Laen road, pass the Chumphon Government Service Office at Sam Kaew Mountain paralleling with the railroad then turn to Highway No. 3180. A famous beautiful beach of Amphoe Pathio. The beach has white fine sand with a small slope which is suitable for swimming. There are plenty of rocks in the southern end of the beach adjoins the foot of the mountain.

#### Royal Initiated Project (โครงการพัฒนาส่วน พระองค์)

is located on Bang Boet Beach, Ban Nam Phu, Amphoe Pathio. From Chumphon city centre, take the Phetchakasem road then take a right turn at Km. 41 and go along this road for 21 kilometres. This land is belongs to King Rama IX. It was organized in 1998 by the royal intention to use this place as the eco-system classroom and researching lab to develop the villager's knowledge in earning for their living. This project's area is located next to the seashore, consists of the sanddune area of 3.2

square kilometres with 10 kilometres long. The top of this dune is 30 metres high from the sea level. Behind the sand dune, there are more than 160 kinds of rare plants from peat swamp forests, beach forests, tropical rain forests and dry evergreen forests. For more information, please contact Royal Initiated Project Office Tel. 08 9292 2814

#### Hat Tham Thong-Bang Boet (หาดถ้ำอง-บางเบิด)

This 5-kilometre long beautiful beach located at Mu 3, Tambon Chum Kho, along Highway No. 4 of Phetkasem Road (Chumphon-Pathio). Take the right turn at Km. 426 and follow the route for 21 kilometres. The highlights of the area consist of many different-shaped limestone and seaside villages parallel to the road and pine trees line, suitable for driving and biking around. This beach is extended to Bang Boet in Prachuab Khi Ri Khan Province.

#### **Amphoe Tha Sae** Pho Ta Hin Chang Shrine (ศาลพ่อตาหินข้าง)

This shrine located next to a foothill which stands next to Phet Kasem road Km. 453. This shrine is scared place where a sacred elephant-shape graven stone. Local fruits and souvenirs shops are available on this area.

#### Wat Thep Charoen or Rub Ror Cave (วัดเทพเจริณ (ถำรับร่อ))

Situated at Mu 4, Tambon Tha Kham. The temple is approximately 4 kilometres from

Hat Tham Thong-Bang Boet





Wat Phrathat Tham Khwan Mueana

Phet Kasem road (Highway No.4), at Km. 490. Thep Charoen temple is announced as the National Archaeological Site on 27 September 1936. The temple is located at the foot of Rap Ro hill where used to be the U-thum Phon ancient city location, Rak Sa Dan seaport town with an old Buddha image which local villagers called "Luang Pu Lak" and 577 Subduing Mara Attitude Buddha images inside the cave. Ai Te Cave is located next to Rup Ro Cave, there are an un-finished reclining Buddha fresco painting on the wall. Moreover, there is Sai Cave where used to be the resident of the superior, consists of beautiful stalactites and stalacmites. On the area of Samakki house, there are the Buddha footprint and a body of Lung Pu Sai which was not vet decayed. Near by are the local museum with the collections of the ancient materials and the leather carving of the shadow puppet show.

#### **Amphoe Sawi** Wat Phrathat Tham Khwan Mueang (วัดพระธาตุถำขวัญเมือง)

is located in Tambon Napho. It is 2 kilometers away from Sawi district by taking the Highway No. 41 to across Sawi River Bridge. Across the Sawi Junction for about 500 metres, there is a crossway on the right hand side of the road. Take a U-turn then turn left and go on for another 500 metres. The pagoda is situated on the octagon base with the height of 20 metres tall. Tourist's interest is the pagoda where the Buddha's relics are enshrined. There is 200-step staircase to the pagoda, and it is located on the top of the hill. The large lawn around the pagoda can be used as an observation spot.

#### Hat Sai Ri Sawi (หาดทรายรีสวี)

It is the beautiful beach of Amphoe Sawi, located at Mu 8, Tambon Tha Hin. This large sand beach is parallel to a long line of many coconut trees. It is good for relaxation and exploring the way of life of local fishermen. Tourists can get there easily by taking Highway no. 41 (Chumphon-Sawi Route), turn into 4003 road (Sawi-Bor Kha Route) for another 6 kilometers, then take Bang Kreng-Ao Manao route for approximately 7 kilometres. There are some accommodations and restaurants available along the beach.


# Amphoe Thung Tako Hat Arunothai (หาดอรุโณทัย)

is located at Mu 1, Tambon Pak Tako. From Phetkasem road, turn left to Highway no. 4096 for 1 kilometre. Visitors can observe the lifestyle of the local fishermen on this quiet beach. Nearby the beach, there is the Prince Chumphon Shrine and Thung Tako mouth, the area where local fishermen depart for their voyage is also located next to this beach.

#### Namtok Klong Phrao (น้ำตกคลองเพรา)

Namtok Klong Phrao or Namtok Thap Chang is a big waterfall in the middle of the forest. It is a beautiful waterfall flowing all year round. There are 5 floors, 3<sup>rd</sup> floor is the highest one with 36 metres high. There are no facilities provided but the outdoor area for camping. Visitors who want to stay overnight must bring the tents. For more information, please contact Ngao Waterfall National Park Office in Chumphon Tel. 0 7784 8181

To get there: This waterfall is located 23 kilometres away from Amphoe Thung Tako by taking Highway No. 41 (Thung Tako-Lang Suan Route) at Km. 57-58. There is the junction at 10 kilometres before reaching Amphoe Lang Suan. Take a right turn and get on the asphalted road, there is a sign shows the way



Somdet Phra Srinagarindra Park

to the National Park Conservation Unit (No. 1/ Klong Prao Waterfall) for another 14 kilometres.

#### Amphoe Lang Suan Somdet Phra Srinagarindra Park (สวนสมเด็จพระศรีนคริบทร์)

is located at Mu 8, Ban Khao Ngen, Tambon Tha Mapra, approximately 65 kilometres from Chumphon by turning right at Amphoe Lang Suan junction (Opposite of Amphoe Lang Suan's entrance) for another 3 kilometres. This park is a good place for relaxation. There are the ornamental plants garden and the statue of the Somdet Phra Srinagarindra on the foothills. Not far from the park is Tham Khao Ngoen (Khao Ngoen Cave). On the cave wall, there is the inscription of King Rama V's initials which engraved on in 1889.

#### Chakri Naruebet Ship Model (เรือจำลอง จักรีนถเบศร)

is located in Mu 3, Tambon Pak Nam Lang Suan, next to Laem Son beach. This model is 29 metres wide, 79 metres long and 6 metres high. This Chakri Naruebet ship model was built by a faith of Pak Nam Lang Suan local villagers with the budget from villagers. Open daily at 08.00 a.m.-08.00 p.m.

#### Ko Phithak (เกาะพิทักษ์)

This small island located at Mu 14, Tambon Pak Nam Jued, 25 kilometres from Lang Suan municipality office. There is a long-tail boat service from Ao Khrok pier to Phithak island. The former name of this island is "Ko Phi Thak" because villagers believed that there are ghosts on the island. The island has some beautiful reefs, and some local villages around the island. There is the 200-metre high scenic point behind the island. When the tide is low, visitors can walk from Ao Khrok pier to the island. Activities and home-stay are provided by local villagers. For information, please contact Tel. 08 1093 1443, 08 9018 0644.

#### Tham Khao Kriap (ถ้ำเขาเกรียบ)

Khao Kriap cave is located in Mu 4, Tambon Ban Kuan, by taking the Chumphon-Lang Suan route for around 80 kilometres or 10 kilometres from Amphoe Lang Suan. There are the stalactites and stalagmites including 370 steps and a monk resident on the foothill.



Namtok Heo Ta Chan



Ban Khlong Ruea Homestay

## Amphoe Lamae Tham Khao Phlu Hot Spring (บ่อน้ำร้อน ถ้ำเขาพล)

This hot spring is in Mu 2, Tambon Suan Tang. From Phet Kasem road, take a left turn at km. 92 to Ban Duad for 500 metres. There are 3 hot springs In each springs, there is hot mineral water rises from the ground with the temperature of 55-56 °c. Visitors can enjoy washing and bathing which could help to cure the illness. Open daily at 09.00 a.m.-06.30 p.m. For more information, please contact Tel . 09 5034 7959

#### Hat Tawan Chai (หาดตะวันฉาย)

This is a large long beach parallel to the line of coconut palms. It is suitable for relaxation and exploring the way of life of local villagers. Tourists can travel to the beach by car from Phetchakasem road at Thung Sawan junction and turn to Amphoe Lamae then turn left along

the way for another 5 kilometres until reached Tawan Chai Beach.

#### Amphoe Phato Namtok Heo Lom (Heo Lom Waterfall) เน้ำตกเทวโทลม)

is located at Ban Bok Fai, Mu 3, Tambon Pak Song, in Kuan Yai Mon Wildlife Sanctuary area. There is a 200-metre long trek from Heo Lom Conservation Unit, past Phato canal and a waterfall which surrounded by different kinds of tropical rain forest plants where is suitable for bird watching and trekking.

To get there: Take Highway No. 4 until reached Wang Takor junction. Take a right turn and go along Highway No. 4006 (Lang Suan-Rat Cha Krut), through Amphoe Phato and take a left turn at Km. 11 for another 8 kilometres.

**Ban Khlong Ruea Homestay** (โฮมสเตย์บ้าน คลองเวือ) is located at Mu 9, Tambon Pak Song. It is surrounded by the rain forest which has



Namtok Heo Phlu Nana

the biological diversity, consists of variety of wild animals and plants especially ferns, and orchids. Some fascinating waterfall such as Heo Plu Nung and Heo Ta Chan waterfall are also situated here. Moreover, for visitors who love to spend the time on activities should not missed visiting fruits and java gardens, bamboo rafting and bird watching etc. For more information, please call Tel. 08 7884 5267 www.klongrua.com

#### Namtok Heo Ta Chan-Namtok Heo Phlu Nung (น้ำตกเหวตาจันทร์-น้ำตกเหวพลหนัง)

It is not difficult to go to these two waterfalls. Visitors can start from Klong Ruea Village and take a short walk to the waterfall. Visitors can spend some times enjoy the freshness of Heo Ta Chan waterfall and the beauty of Heo Phlu

Nung waterfall. Local villagers will lead the way to the waterfall. For more information, please contact Klong Rua Village Tel. 08 7884 5267 www.klongrua.com

#### Pho Ta Mangkre Summit (ยอดเขาพ่อตามังเคร)

Top of the summit is 970 metres high from the sea level, covered with flowers field together with some strange plants and wild animals. Visitors can feel the warmth of nature, a beautiful white-purple Mankre flower and the sea mist. Visitors who want to visit the summit. please contact Phato Watershed forest Fcotourism Club Tel. 08 0719 2009

#### Khao Thung-Namtok Klong Pi (เขาทู่ง-นำตกคลองปิง

Khao Thung is cover 3 provinces of Chumphon,

Ranong and Surat Thani. This large mountain is the main waterway of Lang Suan river. Almost area still be the fully rainforest. Visitors can enjoy the beauty of 50-metre waterfall. For transportation information, please contact Phato Watershed forest Ecotourism Club Tel. 08 0719 2009

# INTERESTING ACTIVITIES Phato Canal Water Rafting (ล่องแพคลอง พะโต๊ะ)

There are many activities for visitors in Amphoe Phato such as water rafting and homestay in the rainforest of Phato, Here is the beginning of river which flows through the mountain and fruits gardens. Some part is a big cataract, suitable for rafting all year round. The water rafting will begins with Ton Nam canal where many wild animals live such as Presbytis obscuras and hornbills. Visitors can spend the time to visit the durian, coffee and mangosteen gardens. For any one who likes trekking, there are some trekking activities such as camping and elephants riding, rafting time around 2-3 hrs. For more information, please contact Phato Watershed forest Ecotourism Club Tel. 08 0719 2009

#### Ko Tao (เกาะเต่า)

is an isolated island in the Gulf of Thailand, 45 kilometres northwest of Amphoe Ko Pha-ngan, 64 kilometres from Ko Samui, 110 kilometres off the coast of Surat Thani, and 74 kilometres off the coast of Chumphon. In the past, turtles came here to lay their eggs because it is a remote island with an intact environment. This was how Ko Tao or Turtle Island derived its name. It is an island of nature and has an abundance of marine life, beautiful coral reefs in shallow and deep sea, a variety of fish in beautiful colours

that divers would dream of, and many white sandy beaches for leisure. Furthermore, there are diving schools with new divers coming to learn basic skills. Many types of bungalows are on offer at different prices for visitors to choose. *Interesting attractions within Ko Tao*:

Ao Tanot (อ่าวโตนด) is a bay to the east. It is a coral spot. There is a cliff that extends to Laem Thian, and beautiful scenery.

Ao Luek (อ่าวลึก) is a bay located to the southeast, surrounded by cliffs. There is a beautiful rocky cape and a coral diving site.

Phato Canal Water Rafting





Kong Hin Chumphon

Laem Ta To (แหลมตาโต๊ะ) is a viewpoint on the mountaintop, overlooking the scenery of Ao Thian Ok and Ao Chalok Ban Kao. There are coconut plantations interspersed with rocks. Hat Sai Ri (หาดทรายรี) is the longest beach with white sand and coral reefs parallel to the beach.

Laem Hin Cho Po Ro (แหลมหืนจปร.) is a cape where the stone incised with the royal initials of King Rama V is located on Hat Sai Ri, as evidenced of a royal marine visit.

Kong Hin Chumphon (กองหินชุมพร) is a pile of underwater rocks away from Ko Tao in the direction to Chumphon. It takes 90 minutes for a boat trip. Coral is found in the sea at a depth of 120 feet. It abounds with fish.

From Chumphon Lomprayah (บริษัท เรือเร็ว ลม พระยา จำกัด)

Bangkok-Ko Tao; takes 9 hours, 1,100 Baht (Ticket include bus and ferry) For more information, please call Tel. 0 2629 2569-70 (Bangkok Office), 07795 1129, 08 1370 4004 (KoTao Office) www.lomprayah.com

Chumphon-Ko Tao: takes 1 hour 45 minutes. 600 Baht. For more information, please call Tel. 08 1956 5644 (Chumphon Office), 0 7795 1129 (Ko Tao Office) www.lomprayah.com

Songserm Rungrueang (บริษัท ส่งเสริมรุ่งเรื่อง จำกัด) Chumphon-Ko Tao; Takes 2 hours 45 minutes, 500 Baht. For more information, please call Tel. 0 2629 3415 www.songserm.com

#### **MAJOR EVENTS**

Phato Rafting Festival (งานเทศกาลล่องแพ พะโต๊ะ) Held during February every years. The highlights of this festival are including of competitions mini-marathon race, rafting, Phato Queen Contest, singing contest and buying some fruits from gardens. For more information, please contact Phato Municipality office Tel. 0 7753 9040.

Chumphon Sea-World Fair (งานเปิดโลกทะเล ชุมพร) The Fair is annually held on March on Sai Ri beach, to promote local incomes and tourism as well as to conserve the natural resources of Chumphon. The activities include a fishing competition, exhibition and contest of pictures of related interesting places contest

as well as mini marathon racing contest etc.

#### Lang Suan's Fruits Fair (งานวันผลไม้เมือง หลังสวน)

This fair is organized annually around August in Auy Chai Market 3. There are a fruits contest, fruits market and processed fruits as well.

Chumphon King's and Princess'cups Boats Race (งานแข่งเรือยาวชิงถ้วยพระราชทาน พระบาทสมเด็จพระปรมินทรมหาภูมิพลอดุลยเดชและ สมเด็จพระเทพรัตนราชสุดาฯ สยามบรมราชกุมารี)

Held annually on August at Hua Wang-Phanang Tak canal, Tambon Na Cha-ang around Nong Yai area.

Traditional Boats Procession and Boat Racing (งานประเพณีแห่พระแข่งเรือ ขึ้นโขนชิงธง ขึงโล่และถ้วยพระราชทาน)

Originally this event began in King Rama III's



Traditional Boats Procession and Boat Racina



Prince of Chumphon Shrine

period around 1844. The festival, commencing annually in October after Thod Ka Thin festival (to observe the annual ceremony of presenting yellow robes to Bhuddist Monks festival) at Lang Suan River. The main activity is the boat procession from various temples and boat racing. The winner is the one who get the flag at the finish line with out sinking. For more information, please contact Lang Suan District Office Tel. 0 7754 1009

#### Raptor Watch Festival (เทศกาลดูเหยี่ยวอพยพ) September, weather in the north of the world, Russia, China, Mongolia, Karea and Japan began to snow and cold weather resulted in birds of prey lived band Northern Hemissphere begin food shortages. These

birds have to travel down the the southern hemisphere, which is warm aidn rich food. Traveling of these birds of prey on Thailand, Chumphon Province, Malayan are is the narrowest part of the Malaya and is ideal for watching birds of prey through a lot of flying each day. It is a hundred in each of the month from September to October of each year.

Held annually during October, arranged by Ta Yang Sub-district Municipality Tel. 0 7755 3360, 0 7755 3497 www.tayangcity.go.th.

#### Celebration in Honoring Prince of Jumborn Shrine (งานเทิดพระเกียรติ กรมหลวง ชมพรเขตรอดมศักดิ์)

Held annually during December 19th-25th, to honors the Father of the Royal Thai Navy, Admiral Krom Luang Jumborn Khet Udomsakdi (Sadej-Tia), whose life and work has been exhibited in this fair. Moreover you can enjoy watching different kinds of exhibitions and theatrical plays as well as many southern local entertainments.

#### **LOCAL PRODUCTS**

Fresh Roasted Coffee "Chumphon Coffee Valley" where is the most Robusta coffee trees planted in Thailand with many brands.

**Fruits** There are plenty of fruits, the famous one is Lep Mue Nang banana and other kinds of fruits which visitors can buy at local souvenirs shops such as mangosteen, pomelo, Sawi pineapple, Lang Suan durian, rambutan, langsat, long kong, wintergreen, durian jam, mangosteen jam etc.

**Bird's Nest** One of the most popular product of Chumphon. Visitors can buy the bird's nest at souvenir shop in Chumphon.

**Seafood** Preserved and fresh such as Ban Pak Hat shrimp paste, Pak Mae Nam Thung Tako fish sauce, mussel and sea catfish are available. Furthermore, there are also have the fresh seafood and some preserved seafood in other local shops.

# **SOUVENIR SHOPS**Amphoe Mueang Chumphon

**Ban Pha Deang Batik Groups** 12/3 Mu 1, Tambon Hat Sai Ri, Tel. 08 1270 1886, 08 6280 3638 Open daily 08.00 a.m.-05.00 p.m.

**Chumphon Bird's nest** 122 Krom Luang Chumphon Road, Tambon Tha Tapao, Tel. 0 7750 7331 Open daily 09.30 a.m.-08.30 p.m.

**Pha Deang Batik** 107 Mu 1, Tambon Hat Sai Ri, Tel. 0 7752 2010, 09 6635 0182

**Tee Ban Nok 2005** 269/17-19 Mu 5, Tambon Na Thung, Tel. 08 1273 6066, 08 0522 4449 **Tham Sing Coffee** 18 Mu 1, Tambon Tham Sing Tel. 08 9292 1919, 09 3578 0281 **Yui Batik** 20 Mu 1 Tambon Hat Sai Ri, Tel. 08 9651 9500

#### **Amphoe Tha Sae**

**Thasae Coffee Group** 274 Mu 9, Thasae-Pathio Road, Tambon Tha Sae Tel. 0 7759 9683, 08 6919 8945

#### **Amphoe Sawi**

**Khao Talu Coffee** 14/1 Mu 5, Tambon Khao Talu, Tel. 0 7762 0009, 08 9475 5446 **S T Coffee** 127 Mu 7, Tambon Na Pho, Tel. 0 7753 1153, 08 5182 9777

#### **Amphoe Lang Suan**

Chinnawat Coffee 182 Mu 7, Tambon Naka, Tel. 08 1616 8992

#### **ACCOMMODATION**

#### **Amphoe Mueang Nong Khai**

Ate' Chumphon Hotel (เอเด้ ชุมพร โฮเทล) 36 Thataphao Road, Tambon Thataphao, Tel. 0 7750 3222 www.atechumphon.com, 56 rooms: 1,650-4,800 Baht

**Bang Khoi Guesthouse** (บางคอย เกสท์เฮ้าส์)112/5 Mu 5 Tambon Tha Yang, Tel. 0 7758 0198, 9 rooms: 450 baht

**Ban Phak Ruen Ruedi** (บ้านพัก รื่นฤดี) 112/3 Mu 1 Chumphon-Pak Nam, Tel. 0 7752 1275, 16 rooms: 450 baht

**Chalida Resort** (ชลิดา วีสอร์ท) 185 Mu 9, Tambon Tak Dad, Tel. 0 7750 2888 www.chalida.com 650-2,400 Baht.

**Chumphon Palace** (ชุมพร พาเลช) 328/15 Pracha Uthit Road, Tambon Tha Taphao, Tel. 0 7757 1715-22, 72 rooms: 550 baht

**Chumphon Garden Hotel** (ขุมพรการ์เดนส์) 66/1 Tha Taphao Road, Tel. 0 7750 6888, 85 rooms: 500–600 baht

**Chumphon Grand Palace** (ขุมพร แกรนด์ พาเลข) 219 Mu 1 Chumphon-Ranong Road, Tambon Wang Phai Tel. 0 7757 4800, 180 rooms: 550–1,500 Baht **Chumphon Park Resort** (ขุมพร ปาร์ค รีสอร์ท)

265/3 Mu 9, Tel. 0 7751 2380, 0 7757 5077-8, 53 rooms: 600-850 baht

**De Sea Almond** (เดอ ซี อัลมอนด์) 119/17 Mu 6, Tambon Hat Sai Ri, Tel. 0 7751 0299 www. deseaalmond.com, 900-2,800 Baht.

**Hat Sai Resort** (ทาดทราย รีสอร์ท) 99/6-7 Mu 7, Tambon Hai Sai Ri Tel. 0 7755 8028, 08 1970 3033, www.hadsairesort.com, 33 rooms: 1,200-3,000 baht

Jansom Chumphon (จันทร์สม ชุมพร) 188/138 Saladaeng Road, Tambon Tha Taphao Tel. 0 7750 2504-10, 105 rooms: 510–1,600 baht

**Khum Sai Ri Resort** (คุ้มทรายรี รีสอร์ท) 100/2 Mu 7, Tambon Hat Sai Ri, Tel. 0 7755 8244-5, 10 rooms: 800-1,500 baht **M.T. Resort** (เอ็ม.ที่ รีสอร์ท) 13 Mu 3 Tel. 0 7755 8153.9 rooms: 950-1.500 baht

Morakot Chumphon (มรกตชุมพร) 118 Thawi Sinkha Road Tel. 0 7750 2999 www.morakot hotel.com, 130 rooms: 450-3,500 baht

Nana Buri (นานาบรี) 355/9 Prach u-thit, Tambon Tha Taphao, Tel. 0 7750 3888, 0 7750 3188 www.nanaburihotel.com, 87 rooms: 700-2,500 baht

Nongmai Resort (น้องใหม่ รีสอร์ท) 285 Mu 1 Tel. 08 0176 3311 www.nongkhaiwhitehotel.com, 66 rooms: 600-1,200 Baht.

**Novotel Chumphon Beach Resort and Golf** (โนโวเทล ชุมพร บีช รีสอร์ทแอนด์กอล์ฟ) 1110 Mu 4 Hat Pharadonphap Road, Tambon Par Nam Tel. 0 7752 9529 www.novotel-chumphon.com, 177 rooms: 4,500-12,000 baht

Palm Sweet Resort (ปาล์มสวีท รีสอร์ท) 115/3 Tambon Bangleuk, Tel. 0 7763 1111, 09 6653 3256 www.palmsweetresort.com, 700-1,200 Baht.

**Paradorn Inn** (ภราคร อินน์) 180/12 Soi Paradorn Inn, Saladaeng Road, Tel. 0 7751 1500, 0 7751 1598 www.chumphon-paradorn.com, 100 rooms: 400-1.100 baht

Pana Thara Hotel (โรงแรมพนธารา) Porramin Munkha Road, 0 7751 1702, www.panatarahotel.com, 27 room: 1,000-1,200 Baht

Retro Box Hotel (ประจักษ์ บังกะโล) 89 Soi 3 Krom Luang Chumphon Road, Tambon Tha Taphao Tel. 0 7751 0333. 06 1735 7333. 700 Baht

Sai Ree Beach Cabana (ทรายรี บีช คาบาน่า) 100 Mu 7, Tambon Hat Sai Ri, Tel. 0 7764 0637, 21 rooms: 800-1,200 baht

South Gate Residence Hotel Chumphon (เซาท์ เกท เรสสิเดนซ์ ชุมพร)115 Mu 6Trirat Road, Tambon Na Thung, Tel. 09 3575 0988, 750-1,000 Baht. Suan Hin Nam Resort (สวนหืนน้ำ รีสอร์ท) 37 Tambon Wungphai, Tel. 0 7765 8755, 30 rooms, 600-900 Baht

The Na Tung (เดอะ นาทุ่ง) 164 Mu 6 Tambon Na Tung, Tel. 0 7750 4448-9, 08 4015 4506, 19 rooms: 500-800 baht

*The Mercy* (เดอะ เมอร์ซี) 19/29 Mu 9, Tambon Tak Dad Tel. 08 6475 8888 www.themercyhotel. com, 32 rooms: 470-970 baht.

Thanisa Resort (ธนิสา รีสอร์ท) 87 Mu 10 U-thumphon Road, Tambon Na Thung Tel. 0 7750 1055-56 www.tanisaresort.com, 36 rooms: 850-1.800 baht

Tawan Chai Resort (ตะวันฉายรีสอร์ท) 68/2 Mu 5 Tambon Nacha-ang, Tel. 0 7750 1874, 0 7762 2833, 30 Rooms: 600-800 baht

Yaravee Beach & Resort (ญารวี บีช รีสอร์ท) 100/2 Mu 7, Tambon Had Sai Ri, Tel. 0 7764 0637, 08 1895 9151, 21 rooms: 800-1,000 Baht.

#### **Amphoe Pathio**

Acadia Resort (อาคาเดีย รีสอร์ท) behind Talat Pho Chai, Tel. 0 4242 2677. 10 bungalows and 6 rooms: 400-1,000 Baht.

Albatross Guesthouse (อัลบาทรอส เกสท์เฮ้าส์)

14/17-8 Thungwualaen Road, Tambon Sapli, Tel. 0 7762 2939, 08 6474 9950, 12 rooms: 350-550 baht.

Ban Talay Thungwualean (บ้านทะเล ทุ่งวัวแล่น) 54/13 Mu 8, Tambon Sa Pli, Tel. 0 7762 2887, 1,000-2,000 baht.

Chanthima Resort (จันทิมา รีสอร์ท) 99/8 Mu 5, Tambon Pak Klong, Tel. 08 1006 8001, 08 9067 4395 www.chanthimaresort.com, 32 rooms: 800-1.200 baht

Chuan Fun Lodge (ชวนฝัน ลอดจ์) 54/3-6 Hat Thung Wua Laen, Tambon Sa Pli, Tel. 0 7756 0230, 6 rooms: 500-2,000 baht

Chumphon Cabana Resort (ชุมพร คาบาน่า รีสอร์ท) 69 Mu 8, Hat Thoung Wua Laen, Tambon Sa Pli, Tel. 0 7756 0245-7, 124 rooms: 1,260-2,200

Clean Wave Resort (คลีนเวฟ รีสอร์ท) 54 Mu 8, Hat Thung Wua Laen, Tambon Sa Pli Tel. 0 7756 0151-2, 08 1832 8186 www.cleanwaveresort. com 30 rooms: 500-2,200 baht

**Hat Suay Resort** (ทาดสวยวีสอร์ท) 9/6 Mu 1 Hat Bor Mao, Tambon Chumkho, Tel. 0 7751 2047, 08 1894 8480, 5 rooms: 500–600 baht

Kamnerd Ploy Resort & Spa (กำเนิดพลอย รีสอร์ท แอนด์ สปา) 1/1 Mu 5, Tambon Pakklong, Tel. 08 1988 8554, 08 1988 8516 www. baankamnerdployresort.com, 26 rooms: 1,500-3,000 baht

Khrua Rimle Resort (ครัวริมเล รีสอร์ท) 3/1 Mu 8, Hat Thung Wua Laen, Tambon Sa Pli Tel. 0 7756 0119, 3 Bungalows: 600-900 baht

Laemtean Home Beach Resort (แหลมแท่น โฮม บีช รีสอร์ท) 53/13 Mu 1 Hat Bor Mao, Tambon Chumkho Tel. 0 7751 2080, 08 9288 2741, 4 rooms: 500 baht

**Pathiu Beach Resort** (ปะทิว บีช วีสอร์ท) Mu 1, Hat Bor Mao, Tambon Chumkho, Tel. 08 5787 4397, 12 rooms: 500 baht

#### Porn Ammarin Resort (พรอัมรินทร์ รีสอร์ท)

49/14-20 Mu 6, Ao Hin Kob, Tambon Chumkho Tel. 0 7751 2027-8, 08 1787 8770,5 rooms : 500 baht

**Tawan Resort** (ตะวัน รีสอร์ท ทุ่งวัวแล่น) 9/2 Mu 8, Tambon Sa Pli, Tel. 0 77 560011, 08 9292 4143, 10 rooms: 700-1,200 baht

#### **Amphoe Sawi**

Mookda Resort (มุกดา รีสอร์ท) 100/25 Mu 4 Phetchkasem Road, Tambon Sawi, Tel. 0 7753 1282, 08 4154 1393, 14 rooms: 600 baht Thong Tom Yai Homestay (โฮมสเตย์บ้านท้องตม ใหญ่) Baan Thong Tom Yai, Tambon Dansawi, Tel. 0 7750 2000, 08 1345 6743

#### **Amphoe Thung Tako**

**Chumphon Sunny Beach Resort** (ขุมพร ชันนี้ บีช รีสอร์ท) 393 Mu 1 Hat Arunothai, Tambon Pak Tako, Tel. 0 7757 9148, 08 3596 4337 www. sunnybeachresort.com, 22 rooms: 950–1,150 baht

Tusita Resort and Spa (สูษิฎา รีสอร์ท แอนด์ สปา) 259/9 Mu 1 Tambon Pak Tako Tel. 0 7757 9073-4 www.tusitawellness.com, 22 rooms: 7,600-23,000 baht

#### **Amphoe Lang Suan**

**99 Bay Resort** (เก้าสิบเก้า เบย์รีสอร์ท) 9 Mu 4 Tambon Pak Nam–Lang Suan, Tel. 0 7755 1133 www.99bayresort.com, 40 rooms: 500-700 baht

**Auay Chai Grand** (อายชัย แกรนด์) 366 Mu 4 Tambon Wang Tako Tel. 0 7754 5196-7, 63 rooms: 600–1.000 baht

**Ban Lae Resort** (บ้านเล วีสอร์ท)155 Mu 4, Tambon Bang Nam Chued,Tel. 08 6328 6629,12 rooms: 2,500–3,000 baht

#### Ban Klang Suan Resort (บ้านกลางสวน รีสอร์ท)

123 Langsuan-Paknam Road, Tambon Leam Sai, Tel. 0 7763 0591, 08 6686 2870, 700-800 baht. **Chai Hat Resort** (ขายหาด วีลอร์ท) 23 Mu 2 Tambon Bang Nam Chued Tel. 0 7755 1327, 08 7266 6506, 25 rooms: 450–700 baht

Home Stay Ko Phithak (โฮมสเตย์ เกาะพิทักษ์) on Phithak Island, Tambon Bang Nam Chued Tel. 08 10931 4443, 08 9018 0644, 450–700 baht/person included 3 meals

Jing Jo Hotel (โรงแรมจิงโจ้) 42/4 Mu 5 Tambon Khan Ngoen, Tel. 0 7754 5246-9, 87 rooms: 350-3,000 baht

**P.N. Seafood and Resort** (พีเอ็น ซีฟู้ด แอนด์ รีสอร์ท) 57 Mu 1 Tambon Bang Nam Chued Tel. 0 7755 1119, 08 9588 0244, 35 rooms: 800–3,000 baht **Phupha Greenview Resort** (ภูผา กรีนวิว รีสอร์ท) 81 Mu 2 Tambon Bang Nam Chued Tel. 0 7755 1634-5, 19 rooms: 500–800 baht

**Pugdee Hotel** (โรงแรมพักดี) 92 Kowngen Road, Langsuan Tel. 0 7754 1414, 09 0628 2873, 800 baht.

#### **Amphoe Phato**

**Ban Phufa Resort** (บ้านภูฟ้า รีสอร์ท) Mu 4 Tambon Pak Song Tel. 0 7752 0055, 0 7752 0075, 08 7821 8700, 4 rooms: 400 baht

**Phu Kwan Mueang Resort** (ภูขวัญเมือง รีสอร์ท) 153 Mu 8 Tambon Phato Tel. 0 7753 9157, 08 7887 6699, 15 rooms: 400–800 baht

**Phu Nam Sai Plam Hill Resrot** (ภูน้ำใส ปาล์ม ฮิลล์ วีสอร์ท) Tambon Pak Song, Tel. 08 1536 8976, 400–800 baht

Rim Khlong Resort (ริมคลอง รีสอร์ท) 8/1 Mu 11, Tambon Phato, Tel. 08 4443 7105, 600-900 baht.

#### Restaurants

#### **Amphoe Mueang Chumphon**

Ai Yha R-Tue (ไอ้หย้าอาดือ) 188/110 Sala Daeng Road, Tambon Tha Taphao, near Ocean shopping mall Tel. 0 7750 2901 Italian Restaurant & Bakery (เฟม อิตาเลี่ยน เรสเตอรอง แอนด์ เบเกอรี่) 188/20-21 Sala Daeng Road, Tambon Tha Taphao Tel. 0 7757 1076,

0 7757 1077 (Thai, India and Western Style) **Kanda** (กานดา) 282/12-14 Porramin Makkha Road, Tel. 0 7751 1707 (Thai and Western Style) **Krua Jae Arng** (ครัวเจียาง)121 Mu 4, Hat Paradornparp, Tambon Pak Nam, Tel. 0 7752 1087, 08 1978 0485 (Seafood)

**Lui Restaurant** (ร้านอาหาร ลุย) 32/6 Mu 4, Hat Paradonphap, Tambon Pak Nam Tel. 07752 1135, 07752 2233 (Seafood)

**Lung Plen Kungluang** (ลุงเผล็นกุ้งหลวง) 62 Mu 7, Tambon Bangmak, Tel. 08 9921 8927 (Seafood) Manlika (มัลลิกา)108/8 Mu 1, Chumphon-Pak Nam Road, inside Mix Hotel, Tel. 0 7750 2291 (Thai Food)

Paksod Kitchen (ครัวผักสด) 110/32 Suksamer Road Soi 9, Tel. 0 7757 1731 (Thai/Vietnam/Europe Food) Paradonphap (กราครภาพ) 2 Mu 4, Hat Paradonphap, Tambon Pak Nam Tel. 0 7752 1401 (Seafood) Ran Prik Hom (ร้านพริกหอม) 32 Tha Taphao

Ran Prik Hom (ร้านพริกหอม) 32 Tha Taphao Road, Tambon Tha Taphao, Tel. 0 7757 0707 (Thai Food)

**Riverside Garden** (ริเวอร์ไซด์ การ์เดนท์) 154/7 Mu 4, Tambon Thayang, Tel. 0 7755 3253

**Yim Restaurant** (ยิมโภชนา) 117/1 Mu 4, Tambon Thungka, Tel. 08 9871 9290 (Thai/ Seafood)

Rungthip (รุ่งทิพย์) Thaweesinka Road, Tambon Thatapao, Tel. 08 9122 5987 (Thai Food)

Suan Arharn Rin (สวนอาหารรินทร์)118 Krom Luang Chumphon Road, near Chumphon trainstation, Tel. 0 7751 1531, 0 7750 1955 (Thai and Chinese Style)

#### **Amphoe Pathio**

Clean Wave (คลีนเวฟ) 54 Mu 8, Hat Thung Wua Laen, Tel. 0 7756 0151-2 (Thai & Seafood) Ruen Chamao (เรือขะเมา) Mu 6, Tambon Chum Kho Tel. 08 6274 3560 (Seafood)

View Seafood (วิว ซีฟู้ค) Hat Thung Wua Laen, Mu 8, Tambon Sa Pli, Tel. 0 7756 0214(Thai & Seafood)

*Kaehaad Kitchen (ครัวเคทาลน์*) 28/1 Mu 8, Thugwualaan Beach, Tambon Saplee, Tel. 0 7756 0208

#### **Amphoe Tha Sae**

*Kaeng Pheka Resort (แก่งเพกา วีสอร์ท)* Phetkasem Road Tel. 0 7765 1432 (Thai & Seafood)

**Khun Sarai** (คุณสาหร่าย) 222 Mu 8, Tambon Tha Kham, Tel. 0 7754 7223-4 **Sum Vieng** (ชุ้มเวียง) Tambon Tha Sae Tel. 0 7759 9037 (Thai Food)

#### **Amphoe Sawi**

Ran Ruean Mai Chai Nam (ร้านเรือนไม้ขายน้ำ)
Tambon Wisai Nue, Tel. 08 1892 1484
Sunee Restaurant (ร้านอาหารสุนีย์) 142 Tambon
Napho, Tel. 0 7753 1159 (Seafood & A La Carte)

#### **Amphoe Thung Tako**

Krua Than Khun (ครัวท่านขุน) 262/6 Hat Arunothai, Tambon Pak Tako, Tel. 0 7757 9161 (Thai & Seafood)

Mer Raya (เมอร์รายา) 259/9 Mu 1, Tambon Pak Tako Tel. 0 7757 9073-4 (Italian & Thai Food)
Pak Tako Seafood (ปากตะโก ซีฟูต) 259/9 Mu 1, Tambon Pak Tako Tel. 0 7757 9044 (Seafood)
Suan Nai Dam (สวนนายดำ) 199 Mu 7, Tambon Tako Tel. 08 9652 0735 (Thai Food & Coffee Shop)
Sunny Beach Seafood (ชันนี้บีช ซีฟูต) 373
Mu 1, Hat Arunothai, Tambon Pak Tako, Tel: 0 7757 9148 (Seafood & A La Carte)

#### **Amphoe Lang Suan**

**99 Bay Resort** (เก้าสิบเก้า เบย์ รีสอร์ท) Pak Nam Lang Suan Beach, 9 Mu 4, Tambon Pak Nam Lang Suan, Tel. 0 7755 1133 (Seafood) **Chai Hat Seafood** (ชายหาด ซีฟูต) 23 Mu 2, Tambon Bang Nam Chuet Tel. 0 7755 1327, 0 7755 1674 (Seafood)

**Krua Lim Lae** (ครัวริมเล) Pak Nam Lang Suan Beach, opposite of Jakkrinarubeth Boat, 669 Mu 3, Tambon Pak Nam, Tel. 0 7755 1699 (Seafood)

Laem Riw(แหลมริ๋ว) 94 Mu 4, Tambon Bang Nam Chuet, Tel. 08 9292 3924 (Seafood)

**Laem Ya Seafood** (แหลมหญ้า ซีฟู้ด) 129 Mu 3, Tambon Bang Nam Chuet Tel. 0 7755 1655, 08 6269 2265 (Thai & Seafood)

**P.N. Seafood** (พี เอ็น ซีฟูต) 57 Mu 1, Tambon Bang Nam Chuet, Tel. 0 7755 1119, 0 7755 1138 (Seafood)

San Sai Seafood (สันทราย ซีฟู้ด) 59 Mu 2, Tambon Bang Nam Chuet, Pak Nam Lang Suan Road Tel. 08 9874 2689 (Seafood)

#### **Amphoe Lamae**

Kha Mu Nok Noi (ขาหมู นกน้อย)179 Mu 7, Highway No.41, Tambon Lamae Tel. 07755 9023 Bangpo Seafood (บางปอ ซีฟู๊ค) Lamae–MaeJo Road (near Lamae beach), Tel. 08 1737 7671

#### **Amphoe Phato**

**Suan Lamyai Kitchen** (ครัวสวนลำใย) 46 Mu 14, Tambon Phato, Tel. 08 1891 2222, 08 1891 3333

#### **USEFULL CALLS**

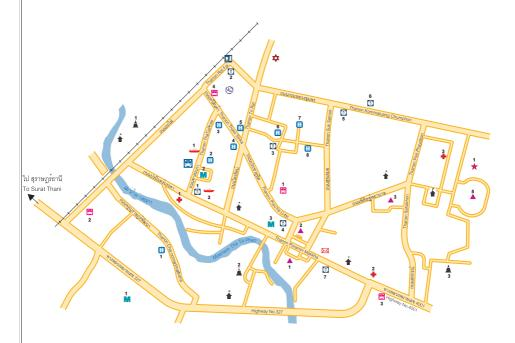
Chumphon Provincial Governer's Office Tel. 0 7751 1551, 0 7757 0355

Chumphon Public RelationTel. 0 7765 8077Chumphon Municipality OfficeTel. 0 7751 1024Chumphon Khet Udomsak HospitalTel. 0 7750 3672Chumphon Provincial Police HeadquatersTel. 0 7750 1039

Highway Police Tel. 1193
Tourist Police Tel. 1155



### แผนที่ตัวเมืองชุมพร CHUMPHON CITY MAP



#### สัญลักษณ์ Legend

ศาลากลางจังหวัด City Hall โดเกลียก School สถานีขนส่ง Bus Terminal ไปรษณีย์ Post Office

แหล่งน้ำ, แม่น้ำ Stream, River

สำนักงาน ททท. Tourism Authority of Thailand สถานีตำรวจ Police Station Road

0 กิโลเมตร Kilometers

#### 🔢 โรงแรม Hotel

- 1 ชุมพร ปาร์ครีสอร์ท Chumphon Park Resort
- 2 โรงแรมชมพร การ์เดน (ท่าตะเภา) Chumphon Garden (Tha Ta Phao) Hotel
- 3 โรงแรมมรกต ชุมพร Morakot Chumphon Hotel
- 4 โรงแรมสุริยา Suriya Hotel
- 5 โรงแรมสริวงศ์ ชุมพร Suriwong Chumphon Hotel
- 6 โรงแรมภราดร อินน์ Pharadon Inn
- 7 โรงแรมจันทร์สม ชุมพร Chansom Chumphon Hotel
- 8 โรงแรมนานาบรี Nana Buri Hotel

#### 📥 วัด Temple (Wat)

- 1 วัดชุมพรรังสรรค์ Wat Chumphon Rangsan
- 2 วัดสบรรณนิมิตร Wat Suban Nimit
- 3 วัดโพธิการาม Wat Phothikaram

- 1 ตลาดกองทุนหมู่บ้าน Kongtun Muban Market
- 2 ตลาดสุดเทศบาลชมพร Chumphon Thetsaban Market 2 ส่งเสริม เอ็กเพรสโบ๊ท Song Soem Express Boat
- 3 ตลาด Market

#### 🛕 สถานที่สำคัญ Place of Interest

- 1 ที่ว่าการอำเภอเมืองชุมพร Amphoe Mueang Chumphon Office
- 2 สำนักงานเทศบาลเมืองชมพร Chumphon Municipality Office
- 3 วิทยาลัยเทคนิคชุมพร Chumphon Technical College 3 ร้านอาหารมาดามอ้วน
- 5 สนามกีฬาจังหวัดชุมพร Chumphon Sport Stadium

#### 🜟 สถานที่ท่องเที่ยว Tourist Attraction

1 ส่วนสาธารณะชุมพร Chumphon Park

#### 🖶 โรงพยาบาล Hospital

- 1 โรงพยาบาลวิรัชศิลป์ Wiratsin Hospital
- 2 โรงพยาบาลหมอเล็ก Mo Lek Hospital
- 3 โรงพยาบาลชุมพร Chumphon Hospital

#### — บริษัทเรือไปเกาะเต่า Boat

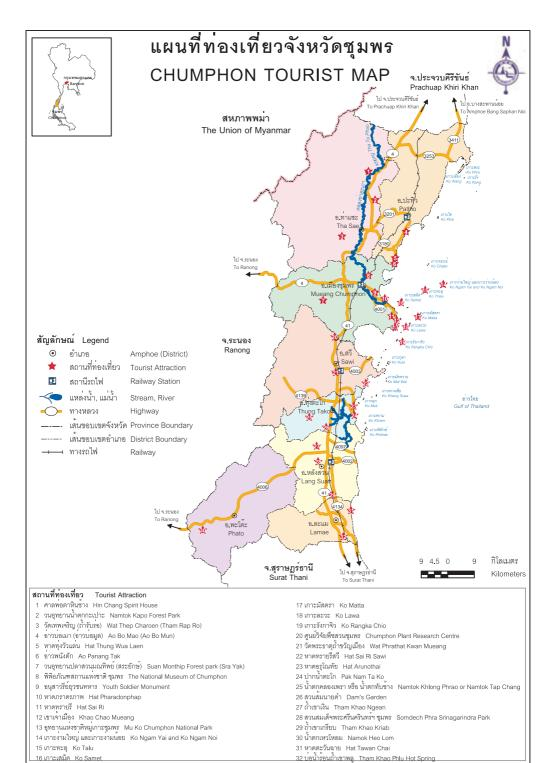
- 1 ลมพระยาสปิดโบ๊ท Lom Phraya Speed Boat

#### 🕕 ร้านอาหาร Restaurant

- 1 ร้านอาหารฉัวคุ้ยกี่ Chua Khui Ki Restaurant
- 2 ร้านอาหารปาปา ซีฟัด
- Pa Pa Seafood Restaurant
- Madam Auan Restaurant
- 4 ร้านอาหารชุมพร พาเลช Chumphon Palace Restaurant
- 5 สวนอาหารรินทร์
- Rin Food Garden Restaurant 6 ร้านนกน้อย Nok Noi Restaurant
- 7 ร้านอาหารถานดา Kanda Restaurant

#### 🖺 บริษัทรถทัวร์ Bus Station

- 1 โชคอนันต์ ทัวร์ Chok Anan Tour
- 2 สุวรรณนที่ ทัวร์ Suwannati Tour
- 3 พัชราภรณ์ ทัวร์ Phatcharaphon Tour
- 4 บริษัท ขนส่งชุมพร Chumphon Bus Station





#### **TOURIST INFORMATION CENTERS**

#### TOURISM AUTHORITY OF THAILAND (TAT) HEAD OFFICE

1600 Phetchaburi Road, Makkasan Ratchathewi, Bangkok 10400 Tel. 1672, 0 2250 5500 Fax 0 2253 7440 E-mail: info@tat.or.th www.tourismthailand.org Open daily 08.30 a.m.-04.30 p.m.

#### **MINISTRY OF TOURISM AND SPORTS**


Tourist Information Center 1<sup>st</sup> floor 4 Ratchadamnoen Nok Avenue, Bangkok 10100 Tel. 0 2283 1556 Open daily 08.30 a.m.-04.30 p.m.

#### SUVARNABHUMI INTERNATIONAL AIRPORT

Arrival Hall 2<sup>nd</sup> Floor Gate No.3 Tel. 0 2134 0040 (24Hrs.) Open daily 08.30 a.m.-04.30 p.m.

#### TOURISM AUTHORITY OF THAILAND, TAT CHUMPHON

111/11-12 Thawi Sinkha Road, Tha Taphao,
Amphoe Mueang, Chumphon 86000
Tel. 0 7750 2775-6, 0 7750 1831
Fax 0 7750 1832
E-mail tatchumphon@tat.or.th
Areas of Responsibility: Chumphon and Ranong
Open daily 08.30 a.m.-04.30 p.m.



Ao Tham Thong-Bang Boet Fisherman Village



November 2018

Information by: TAT Chumphon
Tourist Information Division (Tel. 0 2250 5500 ext. 2141-5)
Designed & Printed by: Promotional Material Production Division
Marketing Services Department.
The contents of this publication are subject to change without notice.
2015 Copyright. No commercial reprinting of this material allowed.



TOURIST HOTLINE

24 hrs. Everyday

Tourist information by fax available 24 hrs. e-mail: info@tat.or.th www.tourismthailand.org